# DEVELOPMENT OF THE BASIN-SCALE HWRF SYSTEM

PRESENTER: XUEJIN ZHANG (AOML/HRD)

DEVELOPMENT TEAMS: AOML/HRD, NCEP/EMC, DTC, GFDL, URI, AND NPS

ACKNOWLEDGEMENT: S. GOPALAKRISHNAN AND F. MARKS (AOML/HRD) V. TALLAPRAGADA (NCEP/EMC) Y. KUO (DTC) JET MANAGEMENT (NOAA) HFIP SUPPORT

# **TEAM MEMBERS**

#### • AOML/HRD

G. Alaka, R. Black, H. Chen, J. Delgado, S. Diaz, S. Goldenberg, K. Sellwood, R. St. Fleur, T. Quirino, J. Zhang, X. Zhang, and HRD colleagues

#### • NCEP/EMC

B. Ferrier, Q. Liu, J. Michalakes, D. Sheinin, M. Tong, S. Trahan, W. Wang, Z. Zhang, and EMC/Hurricane team

#### • DTC

L. Bernardet, L. Carson, J. Frimel, C. Holt, and HWRF task team

#### • GFDL

T. Marchok and M. Bender

• URI

B. Thomas and I. Ginis

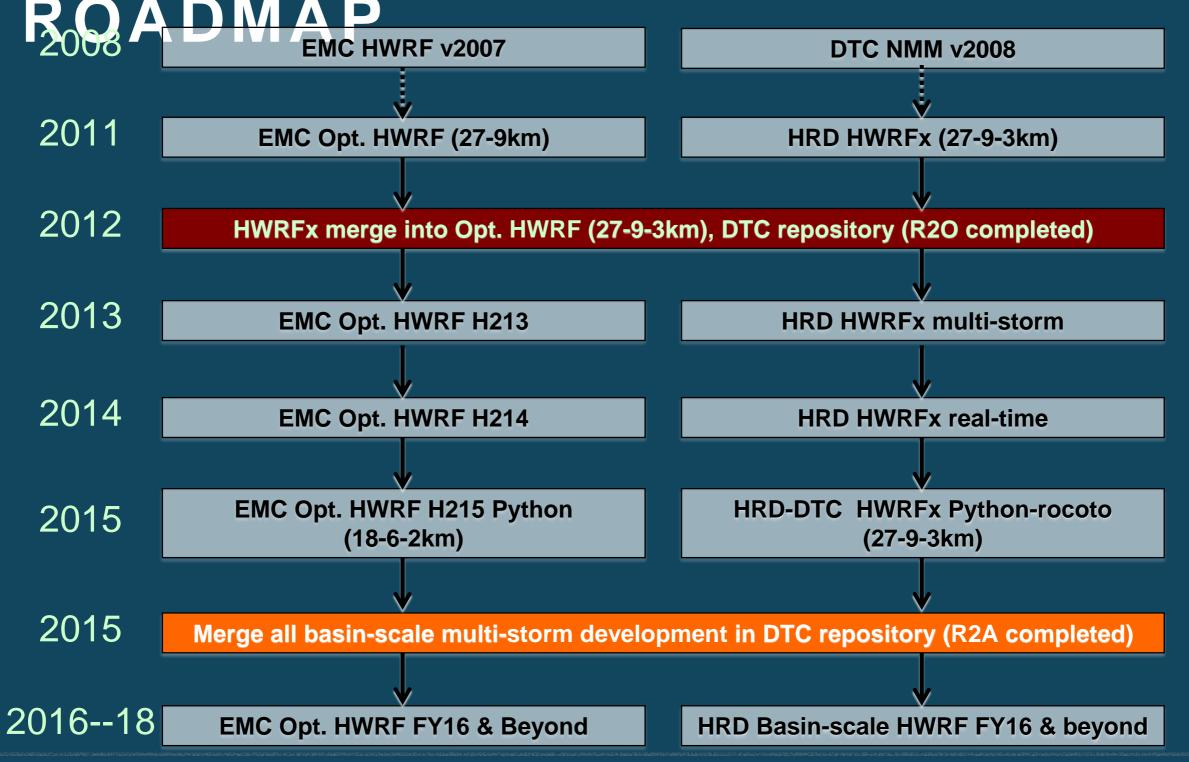
• NPS

M. Boothe, M. Montgomery, and B. Rutherford

## ADVANCING THE HWRF SYSTEM FY16 & BEYOND

	2016*	2017*	2018*	2019*		
Resolution/ Infrastructure	WRF-NMM core V3.7.1a with retention of non-hydrostatic status during the nest movement	Community R2O efforts (HFIP- HIWPP): Basin-scale HWRF NEMS/NMM-B	Upgrades to infrastructure other oceanic basins, HWI local scale modeling for h	RF Ensembles, Global to		
Physics	Microphysics, PBL scheme upgrade	to Sea Spray, Scale-aware, event-aware physics for high-resolution				
DA/ Vortex Initialization	Improve inner core DA (TDR, dropsonde, aircraft recon, clear sky satellite radiances), invest cycling	Hybrid-EnKF DA, advanced vortex relocation procedure, improved GSI/Hybrid techniques, DA for moving nests, HWRF Ensembles in DA, cloudy radiance assimilation Two-Way regional Hybrid DA				
Ocean	Atmos/Ocean/Wave coupling	Improved ocean data assimilation, physics and resolution, unified coupled system for ATL & EPAC				
	HWRF-HYCOM for all oceanic basins (driven by Global RTOFS)					
Waves		Multi-grid surf zone physics, effects of sea spray				
Diagnostics and Product Development	HWRF Ensemble based products, Coupling to Hydrological/ Surge/ Inundation models, advanced model diagnostics based on observations, improved product development					

# DEVELOPMENT AND THE R20/R2A TRANSITION



# DEVELOPMENT AND THE R2O/R2A TRANSITION HIGHLIGHTS

- 2012: Multiple storm multiple nest code developed (AOML, EMC)
- 2012: Multiple nest code R2O transition completed (EMC, AOML, DTC)
- 2013: Basin-scale multiple storm real-time implementation scripts developed (AOML, EMC)
- 2013-14: Basin-scale HWRF system tested and preliminary evaluated (AOML, EMC, DTC)
- 2014-15: Basin-scale Python scripts implementation (O2R) (DTC, EMC, AOML)
- 2015: Multiple storm parallel integration developed (EMC, DTC, AOML)
- 2015: Full multiple storm basin-scale HWRF with 2015 opt. HWRF Python scripting and physics tested (AOML, DTC, EMC)

# **READY FOR R20 TRANSITION**

- Developed parallel integration (EMC, DTC, AOML)
- Implemented Python scripts and Rocoto workflow management for the real-time basin-scale HWRF system (DTC, EMC, AOML)
- Tested the real-time basin-scale HWRF forecasts (AOML, DTC, EMC)
- Tested the retrospective basin-scale HWRF forecasts (AOML, DTC, EMC)
- Prove the value of the basin-scale HWRF (AOML, EMC, DTC)
- Developed genesis capability with the basin-scale HWRF (DTC, EMC, GFDL, AOML)
- Developed genesis products (NPS, AOML, GFDL, EMC, DTC)

#### Color code: Completed; Ongoing

# MILESTONES

- Configure 2015 operational HWRF model (18-6-2km), including NOAH LSM coupling, for basin-scale multi-nested, multi-storm hurricane modeling system (27-9-3km) (AOML, EMC, DTC)
- Implement ocean coupling and ocean initialization for multiple storms in multiple oceans in basin-scale HWRF (AOML, EMC, URI)
- Include ensemble-based data assimilation (2015 HWRF configuration) in basin-scale HWRF (EMC and DTC will work on integrating multi-nest DA and blending techniques to work for the basin-scale system) (AOML, DTC, EMC)
- Run retrospective cases with updated 2015 basin-scale HWRF, evaluate results versus operational HWRF (AOML, DTC, EMC)
- Run basin-scale HWRF with multiple, moving nests real-time in the 2015 demonstration project (AOML, DTC, EMC)
- Test and evaluate land surface (NOAH LSM) coupling for basin-scale HWRF, including evaluating QPF for land-falling storms (AOML, EMC)

#### Color code: Completed; Ongoing; Need resources

# BASIN-SCALE HWRF VS. OPERATIONAL HWRF

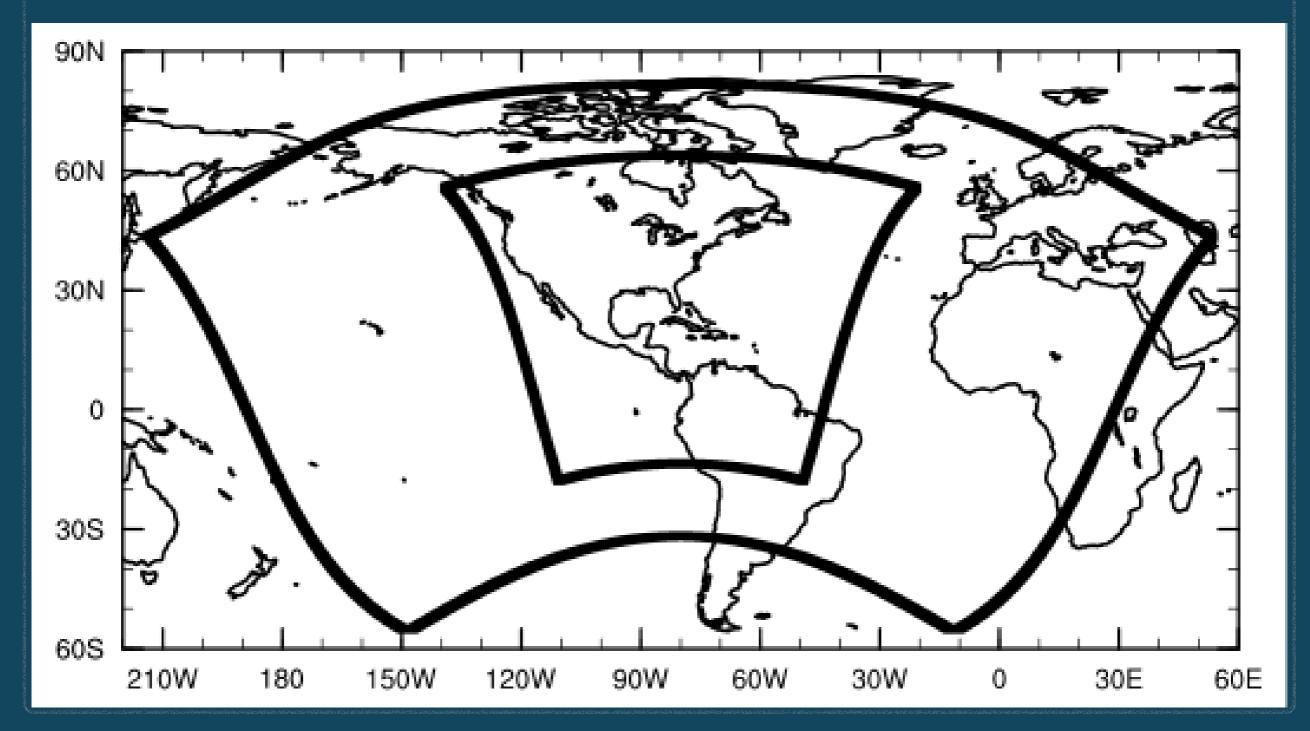
	2013 Opt. HWRF (H213)	2013 Basin-scale HWRF (H3HW)	2014 Opt. HWRF (H214)	2015 Opt. HWRF (H215)	2015 Basin-scale HWRF (H5HW)	
Domain	27 KM: 77.6° X 77.6° 9 KM: 10.5° X 10.14° 3 KM: 7.18° X 6.46°	27 KM: 213.6° X 113.6° 9 KM: 10.5° X 10.14° 3 KM: 7.18° X 6.46°	27 KM: 77.6° X 77.6° 9 KM: 12.66° X 12.18° 3 KM: 7.9° X 7.06°	18 KM: 77.6° X 77.6° 6 KM: 12.74° X 12.29° 2 KM: 7.94° X 7.07°	27 KM: 213.6° X 113.6° 9 KM: 12.66° X 12.18° 3 KM: 7.9° X 7.06°	
Vertical Levels	42 levels	61 levels	61 levels	61 levels	61 levels	
Model Top	50hPa	2hPa	2hPa	2hPa	2hPa	
Vortex Initialization	at 3 KM	at 3 KM	at 3 KM	at 2 KM	at 3 KM	
Data Assimilation	GSI	No GSI	Hybrid	Hybrid + Ensemble (TDR)	Hybrid	
Cycling	Yes (9-3 km vortex)	Yes (9-3 km vortex)	Yes (9-3 km vortex)	Yes (9-3 km vortex)	Yes (9-3 km vortex)	
Ocean Coupling	Yes	No	Yes	Yes	No	
Multiple Storm	No	Yes	No	No	Yes	
Physics schemes						
Microphysics	Modified Ferrier	Modified Ferrier	Modified Ferrier	Modified Ferrier-Aligo	Modified Ferrier-Aligo	
Radiation	GFDL	GFDL	GFDL	RRTMG	RRTMG	
Surface	GFDL	GFDL	GFDL	GFDL(V215)	GFDL(V215)	
PBL Scheme	Modified GFS	Modified GFS	Modified GFS	Modified GFS (V215)	Modified GFS (V215)	
Convection	SAS, No CP (3 KM)	SAS, No CP (3 KM)	SAS, No CP (3 KM)	SAS, No CP (2 KM)	SAS, No CP (3 KM)	
Land Surface	GFDL Slab	GFDL Slab	GFDL Slab	NOAH	NOAH	

# BASIN-SCALE HWRF (H3HW) VS. OPERATIONAL HWRF (H214) VERIFICATION

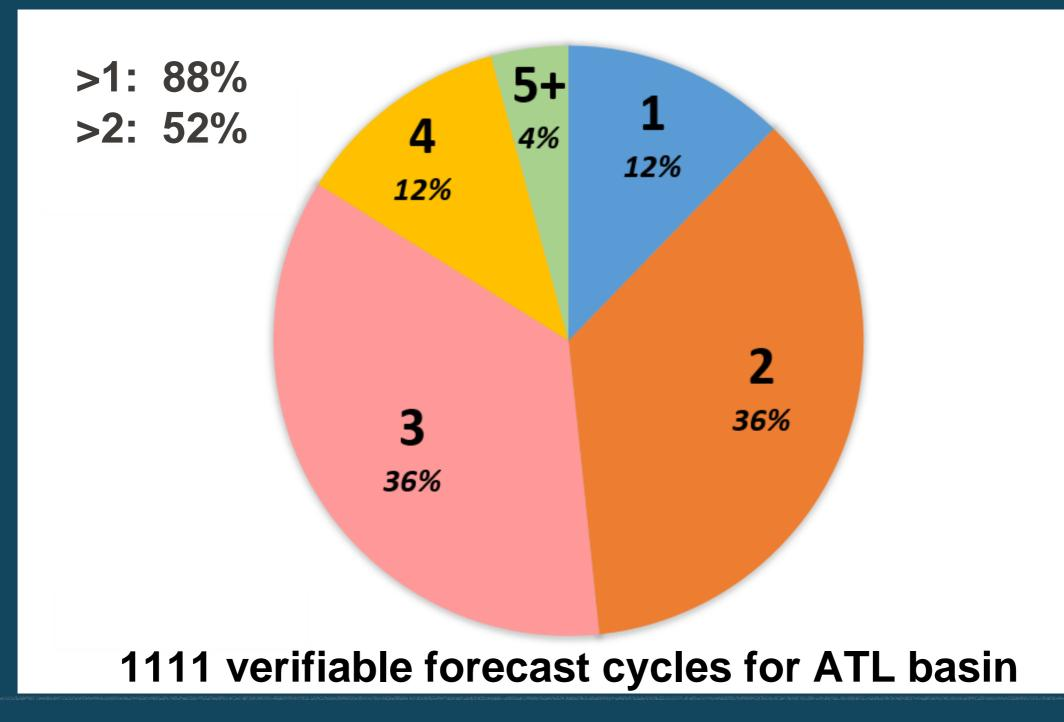
### <u>Commonalities</u>

- > GFS v2012 retrospective forecasts for 2011-2014
- Model top and vertical levels
- > Physics
- Differences
  - Basin-scale HWRF ran up to 4 named or invest storms
  - Basin-scale HWRF no DA in the innermost domain
  - Basin-scale HWRF no ocean coupling (GFS SST were used and static during the 126-hour forecast)

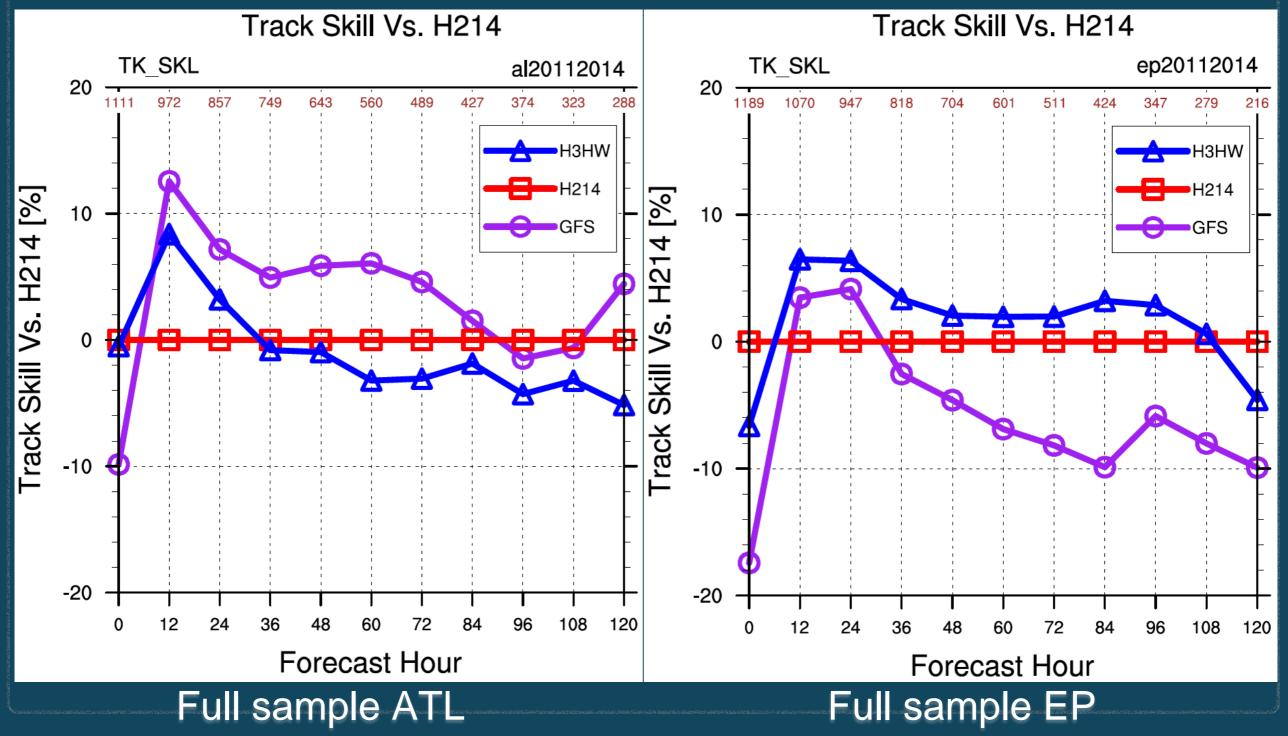
# **BASIN-SCALE HWRF VS. OPERATIONAL HWRF**



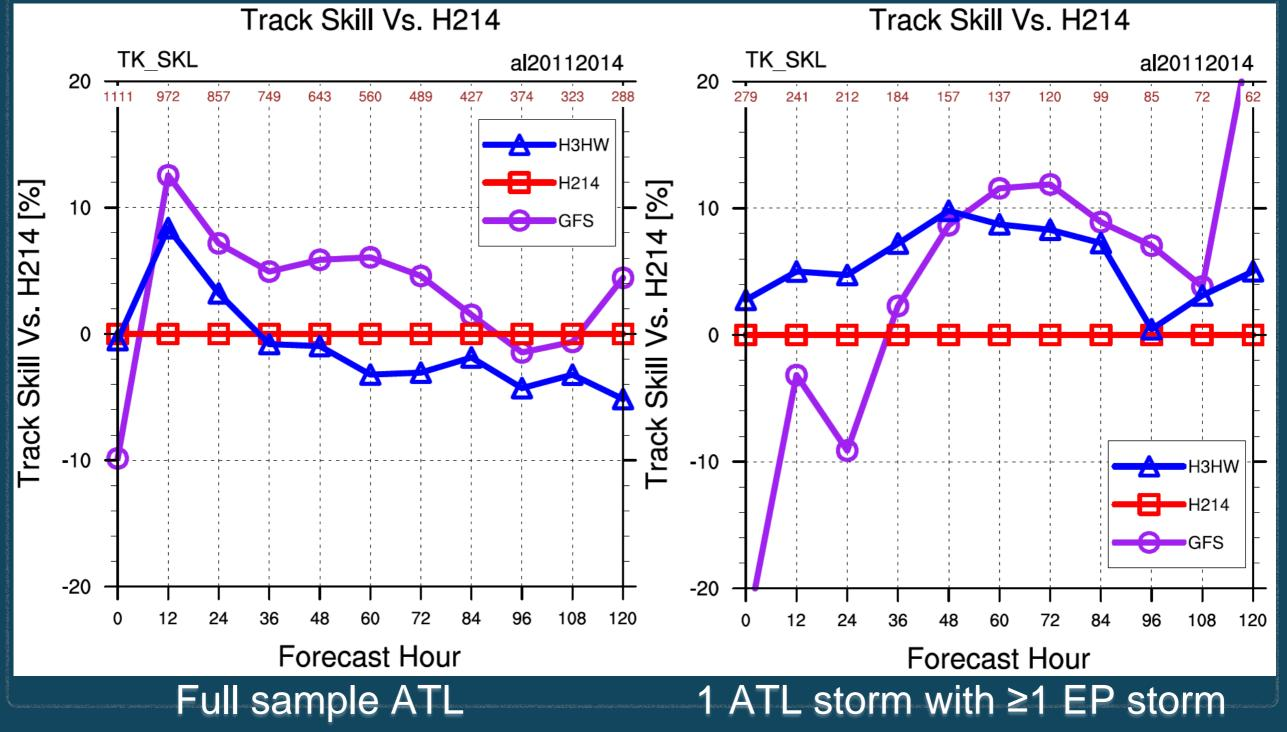
## DISTRIBUTION OF NUMBER OF ATL AND EP TCS AND INVEST STORMS (2011-14)



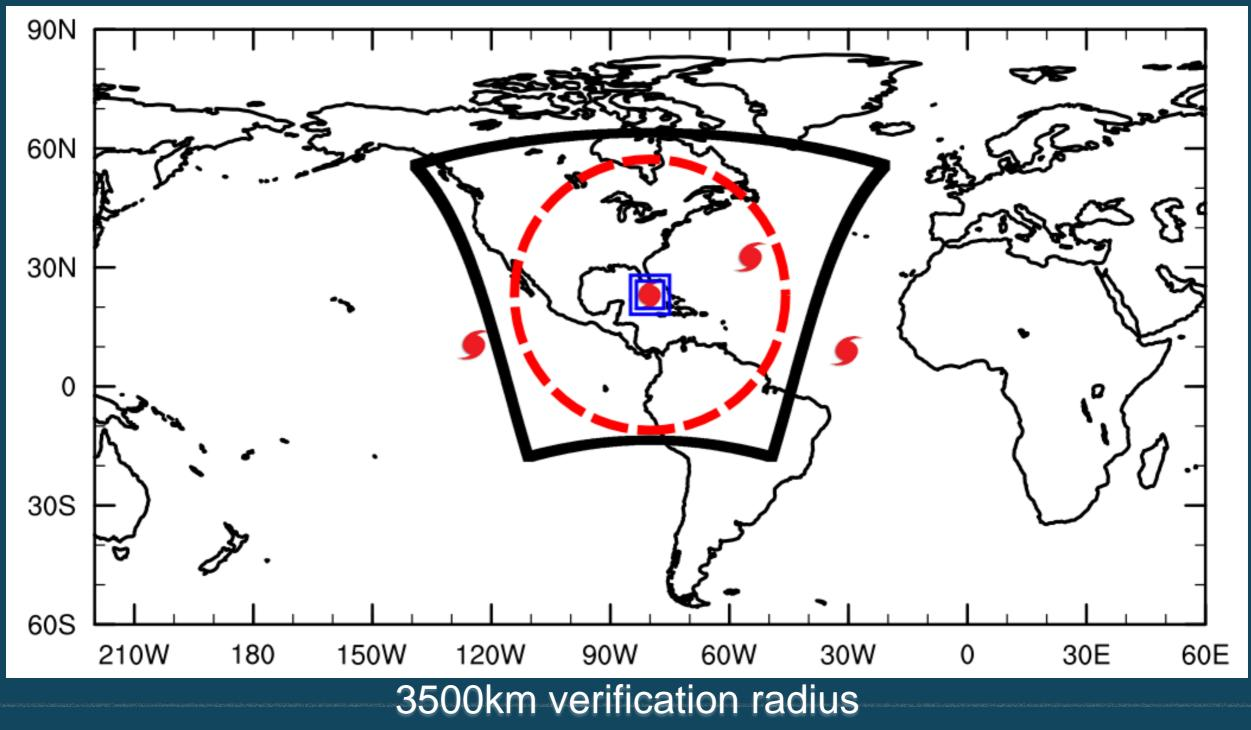
## PROVING THE VALUE OF THE BASIN-SCALE HWRF STRATIFIED VERIFICATION (2011-14)



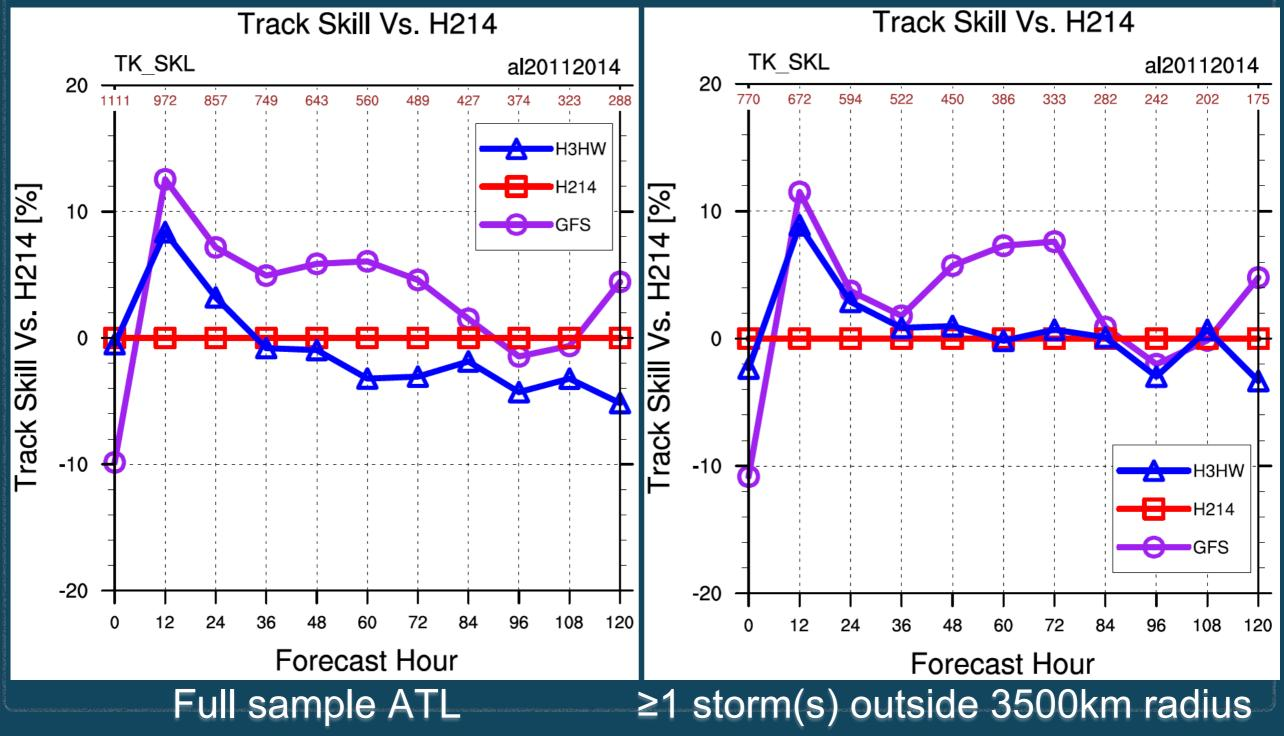
## PROVING THE VALUE OF THE BASIN-SCALE HWRF STRATIFIED VERIFICATION (2011-14)



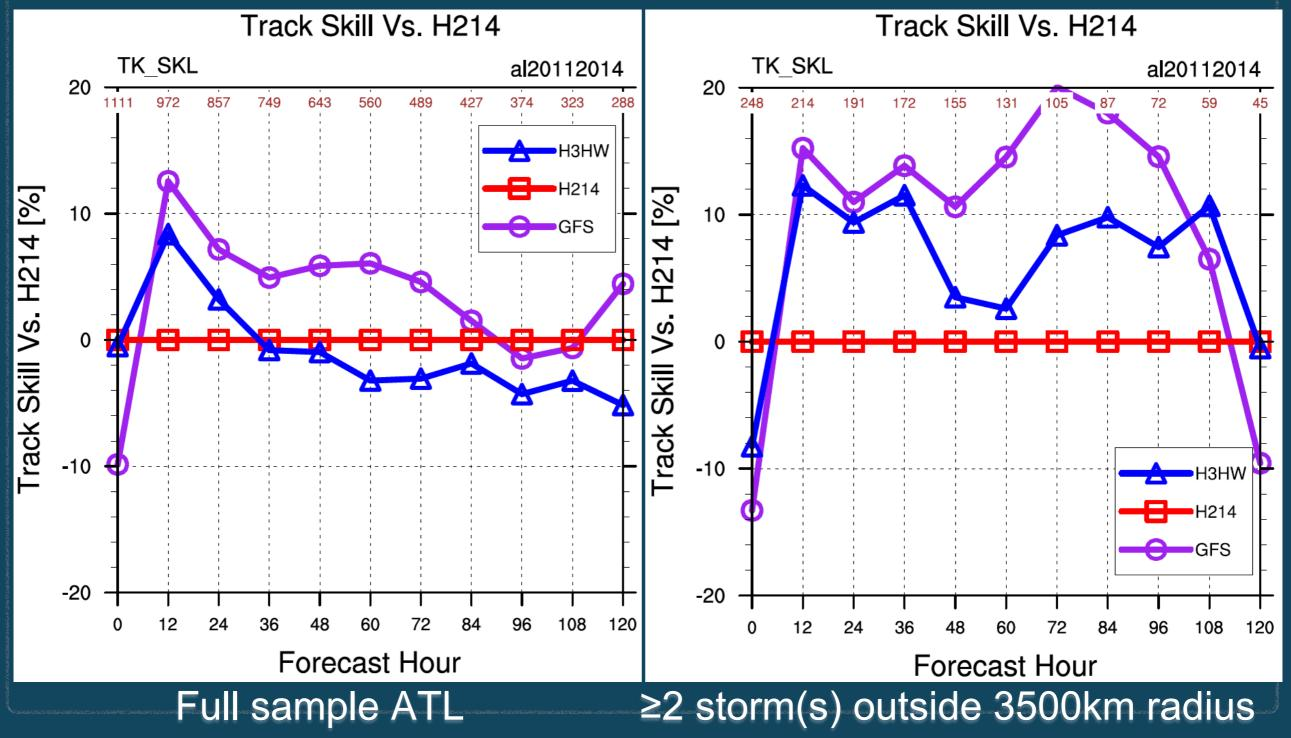
### PROVING THE VALUE OF THE BASIN-SCALE HWRF STRATIFIED VERIFICATION



## PROVING THE VALUE OF THE BASIN-SCALE HWRF STRATIFIED VERIFICATION (2011-14)



## PROVING THE VALUE OF THE BASIN-SCALE HWRF STRATIFIED VERIFICATION (2111-14)



### **BASIN-SCALE HWRF SYSTEM:** DEVELOPMENT PRIORITIES

- Multi-basin ocean coupling (MPIPOM/HYCOM)
- Ensemble capability
- Multiple storm-scale DA infrastructure/implementation (TDR hybrid)
- Outermost domain DA infrastructure/implementation (satellite hybrid and experimental satellite data)
- Genesis capability
- 1km resolution infrastructure/implementation (I/O, scalability)

### **BASIN-SCALE HWRF SYSTEM:** EVALUATION PRIORITIES

- Retrospective forecasts (2013-15) with basin-scale HWRF v2016
- Stratified verification
- Assess the value of basin-scale HWRF
  - Genesis capability and products
  - > Multi-storm effects
- Assess effect of the vortex and basin domain satellite DA
- Explore the value of 1km upgrade

# EXTRA SLIDE

# FUTURE OUTLOOK 5-25 YEARS:

	5-10 years	2020+	
Resolution/ Infrastructure	Basin-Scale HWRF with multiple moveable nests (at cloud resolving resolutions) and high-resolution HWRF ensembles Higher (1km) resolution Downstream applications (including landfall related storm surge, waves, flooding and inundation)	Global to Local Scale Modeling to capture multi-scale interactions High-Resolution Ensembles for events of interest	
Physics	Observations based physics Incorporate effects of sea-spray, aerosols, waves, boundary layer rolls – explicit representation of inner core processes	Ensemble based physics approach	
DA/ Vortex Initialization	Hybrid/EnKF with 4-D VAR Vortex initialization within the DA, focus on assimilation of all-weather radiances and aircraft data	Part of the data assimilation for global system	
Ocean/Wave/Lan d	Fully coupled ocean-wave-land- atmosphere system		
Products & Downstream applications	MEETING THE NEXT-GENERATION NEEDS OF HURRICANE SPECIALISTS AT NHC AND JTWC		