

2018 Operational Hurricane Model Upgrades at NCEP Much improved operational forecast guidance for <u>global tropical cyclones</u>

Avichal Mehra

(on behalf of the EMC Hurricane Project Teams)

NCEP/NOAA/NWS, NCWCP, College Park, MD 20740.

in collaboration with HRD, DTC, NHC, GFDL, ESRL, CCU, OU and others.

HFIP Meeting, August 22, 2018

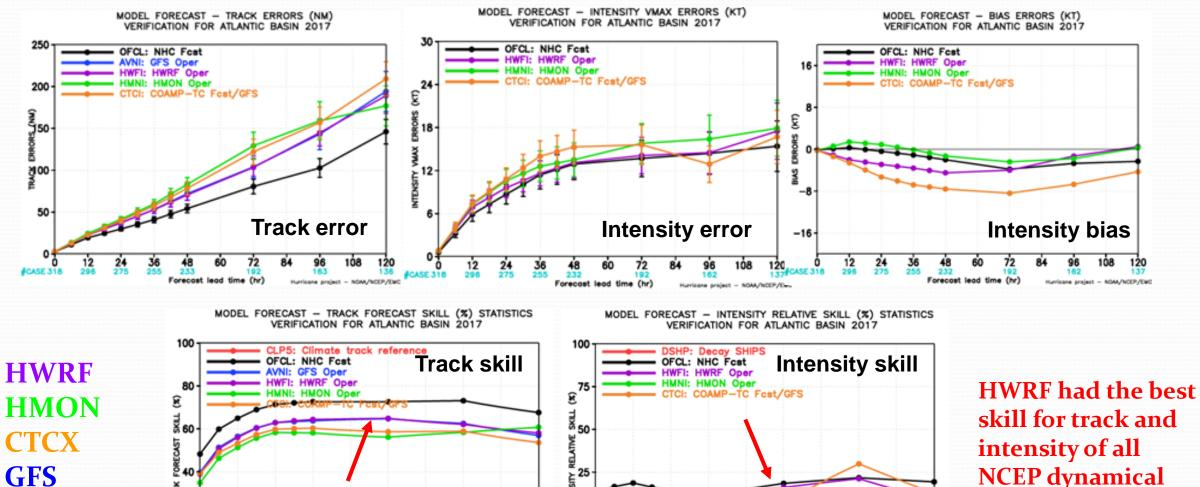


Outline

- > 2017 Performance
- > 2018 HWRF upgrades (H218)
- > H218 performance in the NATL and EPAC Basins
- > 2018 HMON upgrades (M218)
- > M218 performance in the NATL and EPAC Basins
- >H218, M218 maintain diversity
- A word on current/future plans

HWRF/HMON in the 2017 North Atlantic Basin

Real-Time Performance (Early Guidance)



NTENSI

CASE 295

24

274

108

Hurricone project - NOAA/NCEP/EMC

SKILL PLOT RELATIVE TO THE DSHP MODEL

72

192

Forecast lead time (hr)

108

Hurricone project - NOAA/NCEP/EMC

162

120

OFCL

20

SKILL PLOT RELATIVE TO THE CLP5 MODEL

72

192

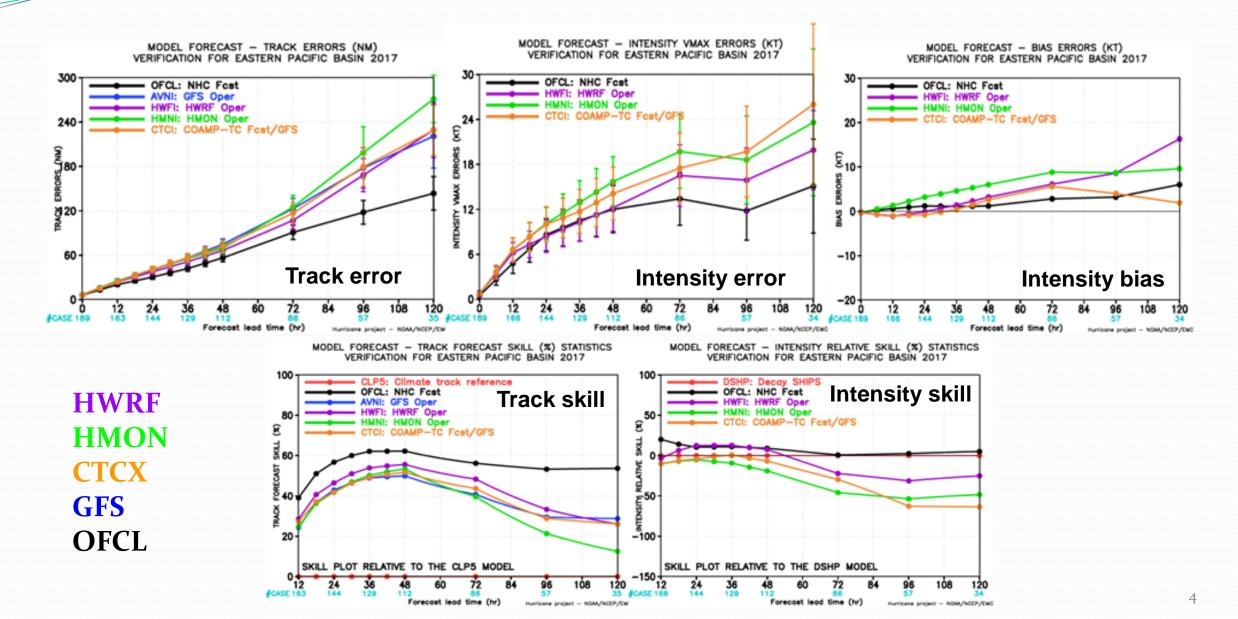
Forecast lead time (hr)

skill for track and **NCEP dynamical** models in the 2017 NATL basin.

HWRF/HMON in the 2017 Eastern Pacific Basin

Ē

Real-Time Performance (Early Guidance)





FY18 NCEP Operational Hurricane Models

I. 2018 HWRF v12.0.0

II. 2018 HMON v2.0.0



FY18 HWRF (H218) Upgrades

System & Resolution Enhancements

- Framework upgrade to HWRFV3.9.1 with bug fixes
- T&E with 2017 GFS IC/BC
- Increase horizontal resolution to 1.5/4.5/13.5 km, with adjusted domain sizes for do1, do2 and do3
- Increase vertical resolution for non-NHC basins to 75 levels
- Code optimization (IBM analyst)

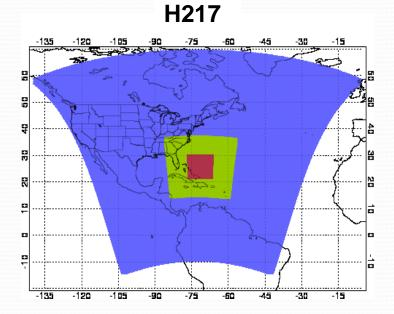
Physics Advancements

- Radiation, RRTMG- cloud overlap (DTC)
- Adjust horizontal diffusion and damping coefficients
- Updates/options for PBL schemes (GFSEDMF changes for in-cloud mixing; YSU)
- Update/tune scale-aware SAS scheme or adopt G-F cumulus scheme

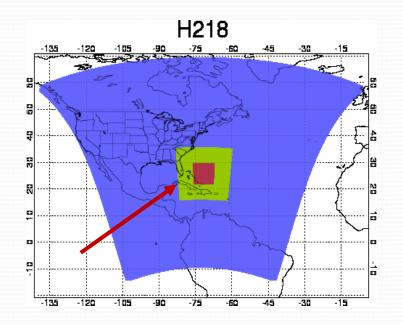
- Initialization/Data Assimilation Improvements
 - Stochastic physics for DA ensembles
 - GSI upgrades, changes (disable SSMI Channel 2)
 - Admit new data sets (GOES-16 AMV's, NOAA-20, SFMR, Dropsonde drifts, TDR from G-IV)
 - Extend DA to Western Pacific Basin
 - Use full ensemble co-variances
- Coupling and other upgrades
 - Unified HMON/HWRF coupler
 - Use of double precision coordinates in coupler for moving nests
 - Add ocean coupling (HYCOM) for Southern Hemisphere basins
 - Wave initial conditions from global wave model

Items in Red: first time in 2018

Adjusted Domain Sizes for 2018 HWRF with Higher Horizontal Resolution



Res:	2/6/18 km
d01:	288 x 576 (77.7°)
d02:	265 x 532 (23.9°)
d03:	235 x 472 (7.1º)



Res:	1.5/4.5/13.5 km
d01:	390 x 780 (77.2°)
d02:	268 x 538 (17.8°)
d03:	268 x 538 (5.9º)

Modified Cloud Overlap Method for RRTMG Radiation Scheme

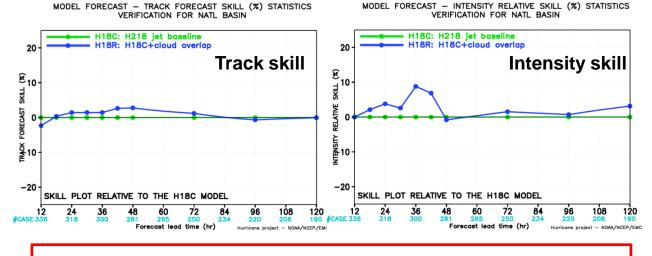
"Maximum-random" (FY2017 HWRF)

• Continuous cloud layers overlap as much as possible; blocks of cloud layers with clearance between are oriented randomly

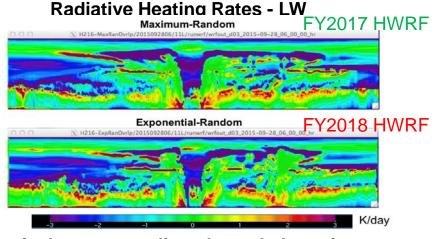
"Exponential-random" (FY2018 HWRF)

• Continuous cloud layers use overlap that transitions exponentially from maximum to random with distance through clouds, blocks of cloud layers with clearance between are oriented randomly

• Constant decorrelation length ($Z_0 = \sim 1-2 \text{ km}$) controls rate of exponential transition



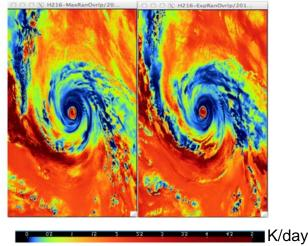
Overall positive impacts for both track and intensity



Vertical west-east slice: through Joaquin eye

Radiative Heating Rates - SW

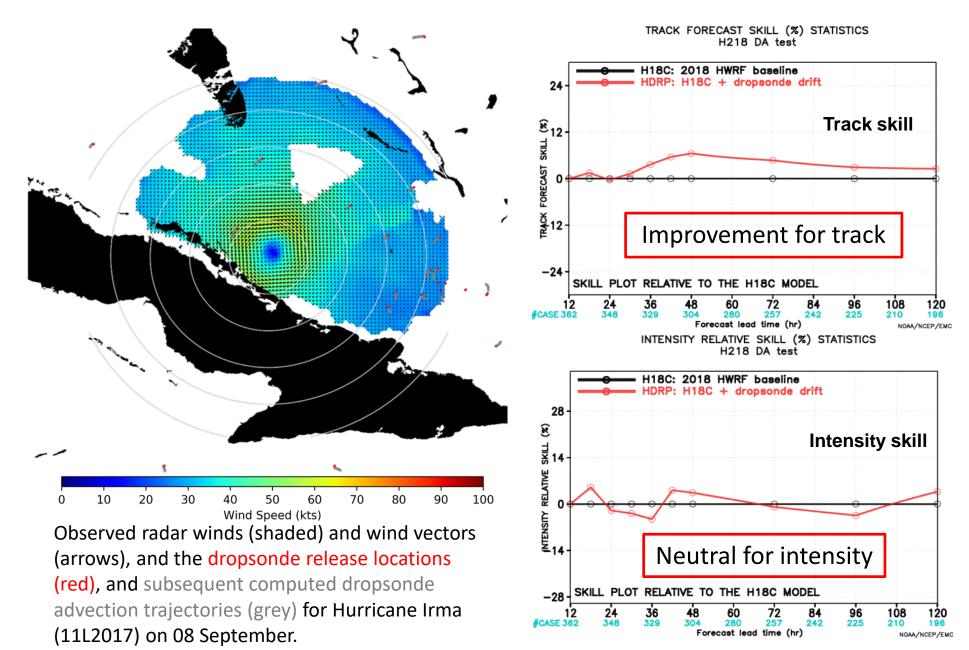
Maximum-Random Exponential-Random



FY2017 HWRF FY2018 HWRF Inner nest at ~900 hPa, Joaquin

Dropsonde Drift Calculations

Ę



2018 HWRF Configurations (for NATL & EPAC)

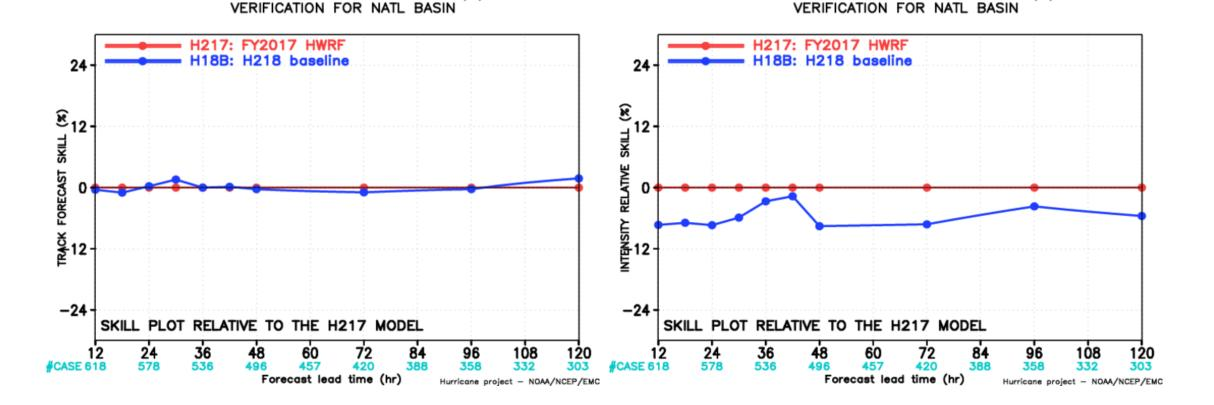
- ➢ H217: FY17 HWRF using 2017 GFS
- ➢ H18B: baseline experiment
 - Framework and GSI upgrades
 - Unified HWRF/HMON coupler

H18B ≡ H217 (with no other system, physics or DA upgrades in 2018)

H18B Performance: Track and Intensity Skill

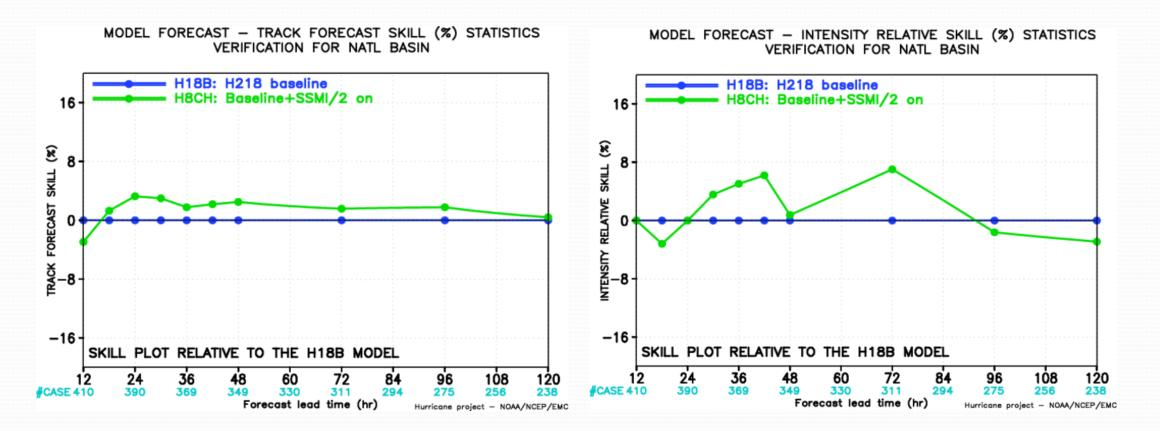
MODEL FORECAST - INTENSITY RELATIVE SKILL (%) STATISTICS

MODEL FORECAST - TRACK FORECAST SKILL (%) STATISTICS



Track skill for H18B is neutral with respect to H217 but intensity is considerably behind. The intensity skill is degraded by almost 8% at Days 1 and 2. Intensity skill remain behind by more than 5% at Days 3 and 5.

Track and Intensity skill for NATL basin (2015-2017) (Impact of SSMI Channel 2 Data on Baseline)



With SSMI/2 data, there is improvement in track skill for all lead times of around 2-3%. Intensity skill improvements are larger (~ 6% at hr 44 and ~7% at hr 72).

2018 HWRF Configurations (for NATL & EPAC)

- ➢ H217: FY17 HWRF using 2017 GFS
- ➤ H18B: baseline experiment
 - Framework and GSI upgrades
 - Unified HWRF/HMON coupler
- ➢ H8SC: H18B + horizontal resolution changed to 13.5/4.5/1.5 km
- ➢ HP2H: H8SC + modified d02, d03 domains (H8SL)
 - Cloud overlap modifications in RRTMG
- > HP3H: HP2H + data assimilation upgrades
- > H218: HP3H + adjustment to horizontal diffusion parameters
 - Final FY18 HWRF configuration

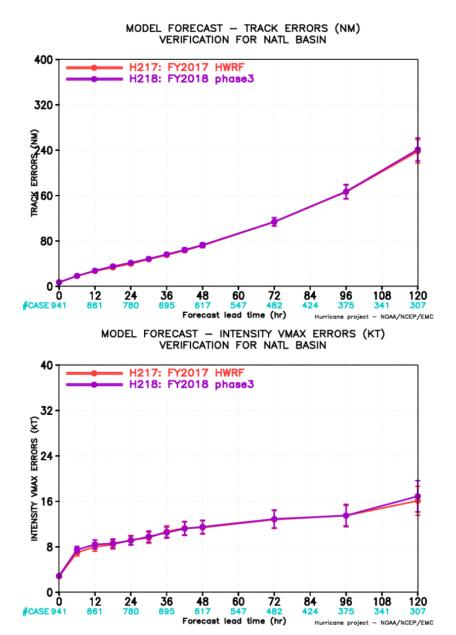
HWRF Upgrade Plan for 2018 Implementation

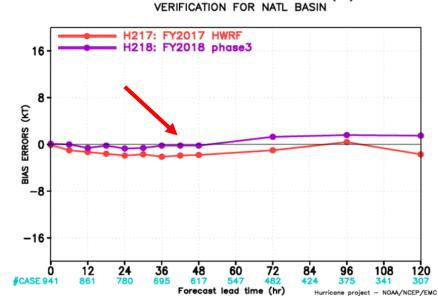
Multi-season Pre-Implementation T&E

	Model upgrades	High resolution	Physics and DA upgrades		Combined
	Baseline (H18B)	H8SC	Physics (HP2H)	Data Assimilation (HP3H)	H218
Description	 Framework upgrade to HWRFV3.9a; GSI upgrades; Unified Coupler. 	Baseline + Higher horizontal resolution (1.5/4.5/13.5 kms)	Cloud overlap; PBL changes	Add dropsonde drifts; add SFMR, G-IV TDR; Stochastic physics DA	Baseline + all physics changes + all DA upgrades + adjusted diffusion coeffecients
Cases	Three-season 2015-2017 simulations in NATL cases (~1000)	Priority cases for 2015-2017 retrospectives in NATL (~1000)	Priority cases for 2015-2017 retrospectives in NATL (~1000)	Priority cases for 2015-2017 retrospectives in NATL/EPAC (~2000)	Three-season 2015-2017 retrospectives ~3000 simulations in all TC basins
Platform	WCOSS/Jet	WCOSS Cray	WCOSS/Jet	WCOSS/Jet	WCOSS Cray/Jet

HWRF (H218) Verification for Atlantic Storms (2015-2017)

H218 Performance (NATL Basin): Track and Intensity Errors





MODEL FORECAST - BIAS ERRORS (KT)

H218 has very similar track errors

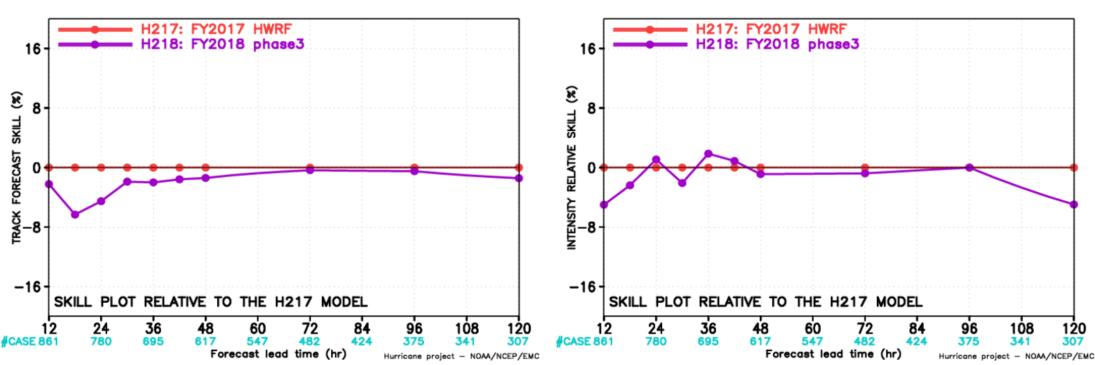
compared to H217. H218 has also similar intensity errors which is a substantial improvement over H18B.

H218 has much lower bias errors as compared to H217 for early lead times.

Track and Intensity Skills: NATL Basin (Late Model)

MODEL FORECAST - TRACK FORECAST SKILL (%) STATISTICS

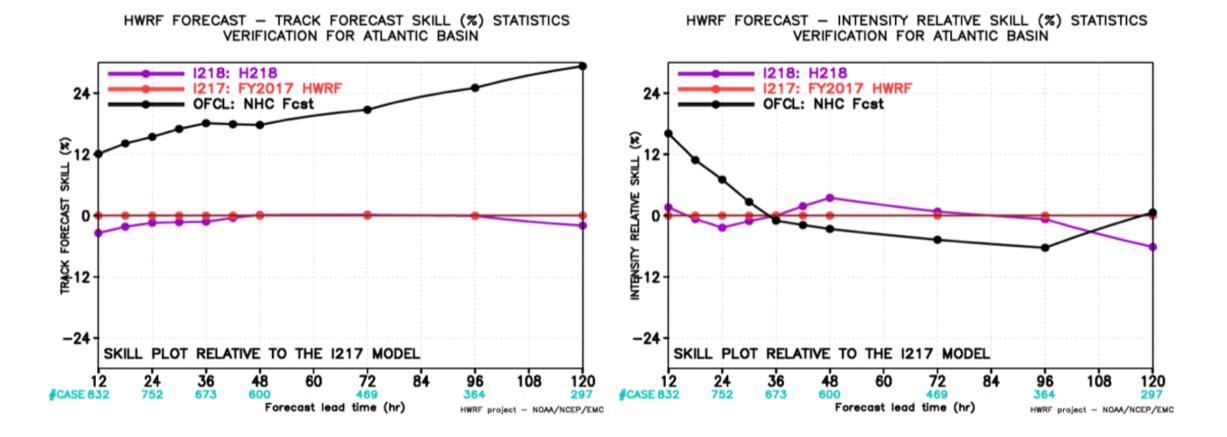
VERIFICATION FOR NATL BASIN



MODEL FORECAST - INTENSITY RELATIVE SKILL (%) STATISTICS VERIFICATION FOR NATL BASIN

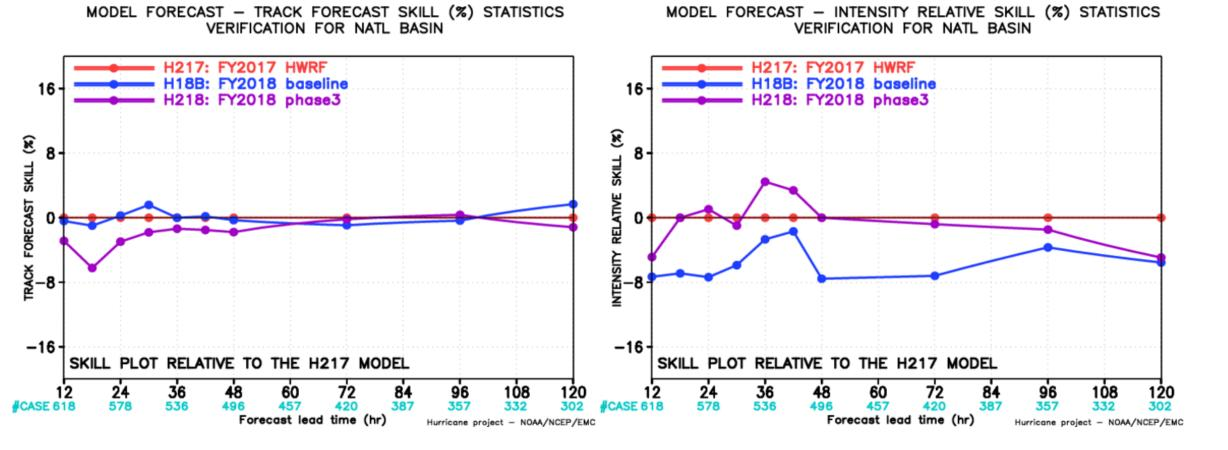
Track skill for H218 is neutral compared to H217 after 30 hrs. Intensity shows some improvements (< 2%) in the first 2 days but lower skill at Day 5. Overall both are close to neutral.

Track and Intensity Skills: NATL Basin (Early Model)



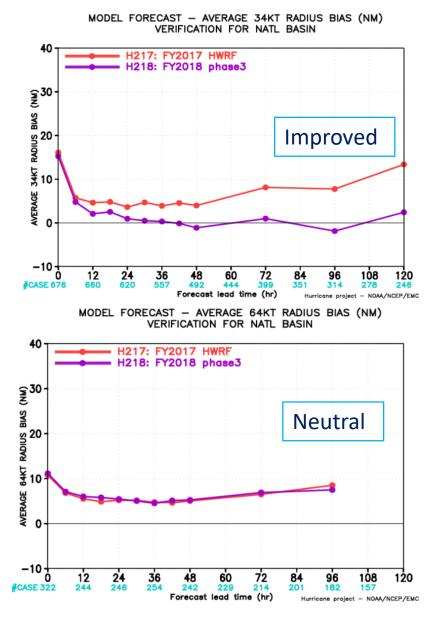
Track skill for H218 is neutral with respect to H217 results. Intensity skill is neutral to positive through Day 4 but negative at Day 5. H218 beats official intensity forecasts between hrs 36 and 108.

H218 and H18B vs H217 (NATL Basin): Track and Intensity Skills

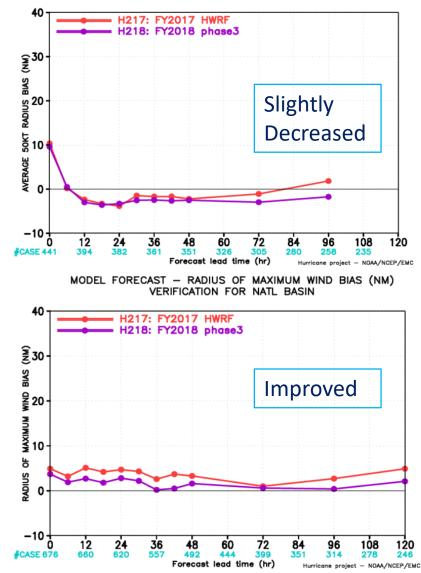


Track skill for H218 and H18B are very similar and neutral with respect to H217. For this homogenous sample, intensity skill of H218 is ahead of H18B by >5% through Day 3.

H218 Performance (NATL Basin): Storm Size Improvements*

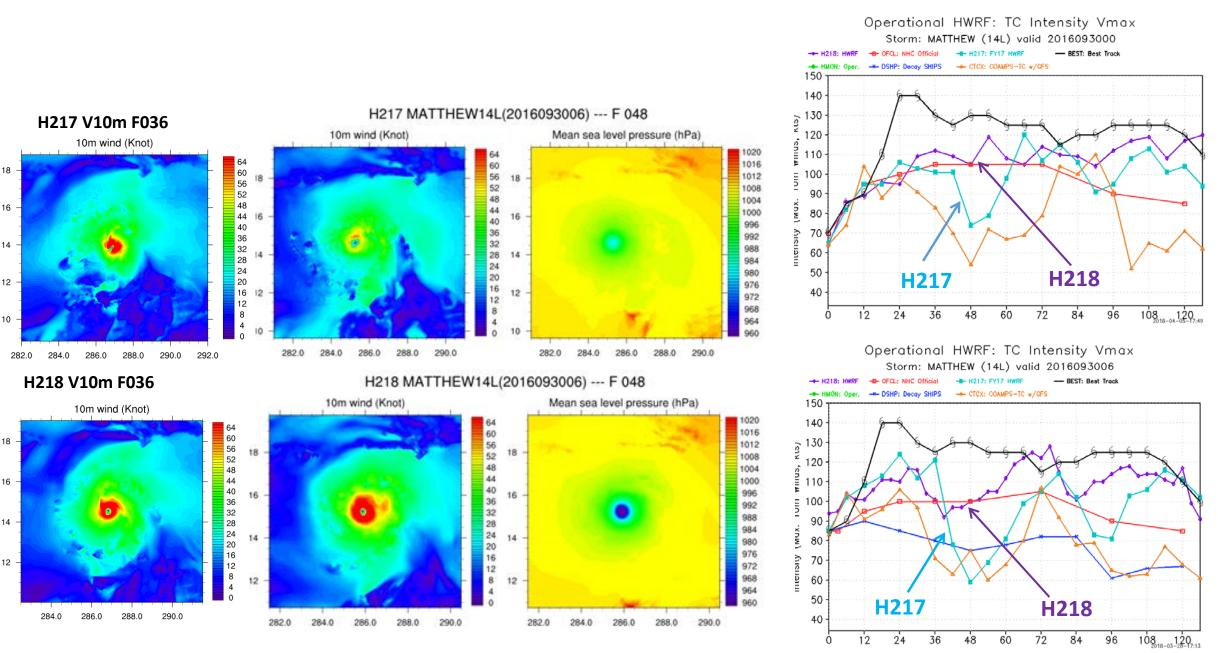


MODEL FORECAST - AVERAGE 50KT RADIUS BIAS (NM) VERIFICATION FOR NATL BASIN



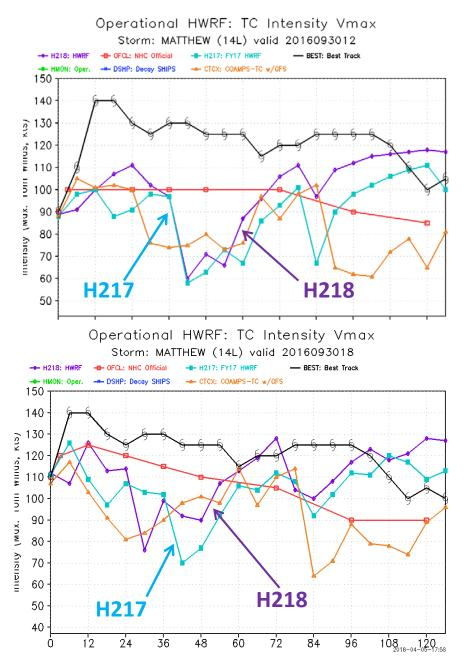
* official storm size estimates can have large errors for non-recon storms especially for RMW

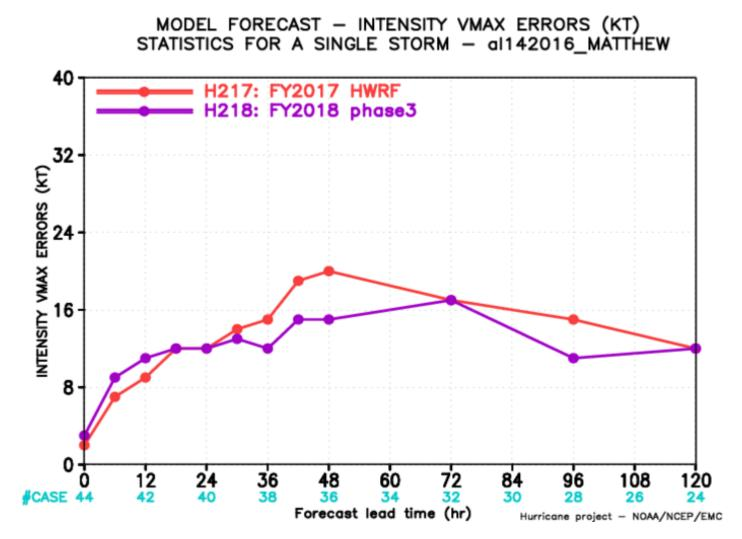
Intensity Oscillations for Matthew Improved in H218



21

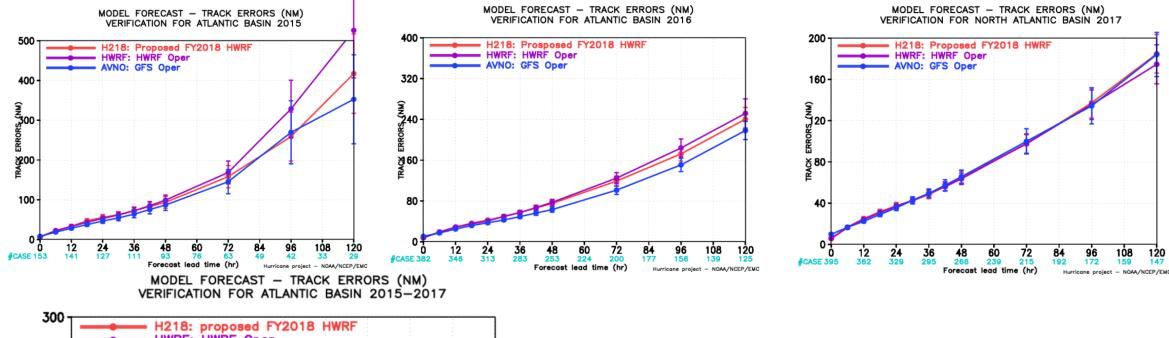
Even though not eliminated, overall errors are reduced.

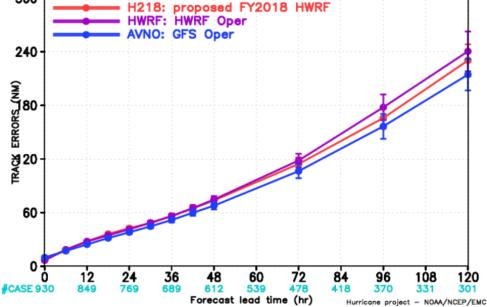




H218 intensity errors are substantially reduced for Hurricane Matthew beyond Day 1.

Historical H218 Performance (NATL Basin): Track Errors from 2015-2017



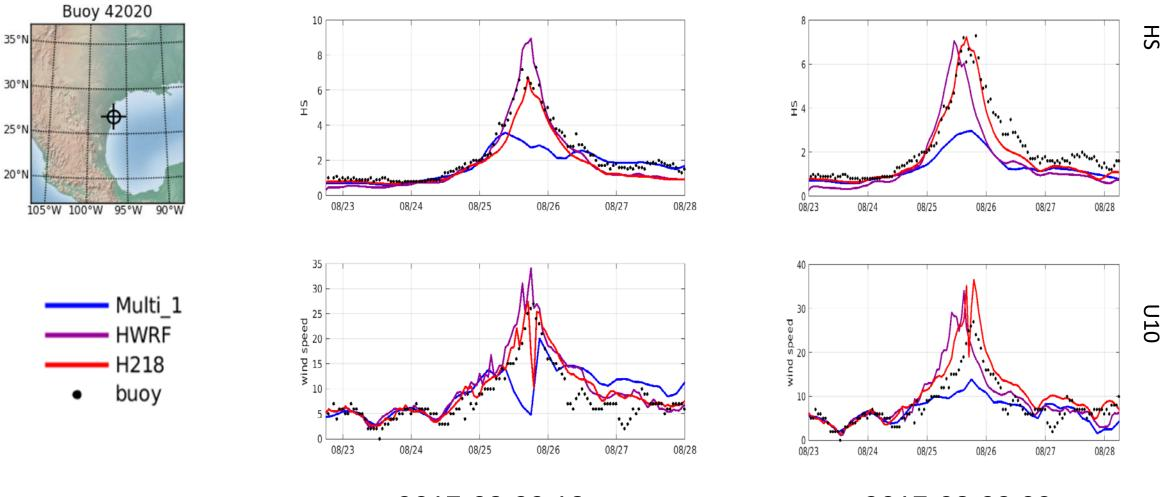


Retrospective H218 results maintain track error improvements over operational HWRF and GFS for individual years 2015-2017 (top panels) and overall (left panel) for the last 3 years.

120

147

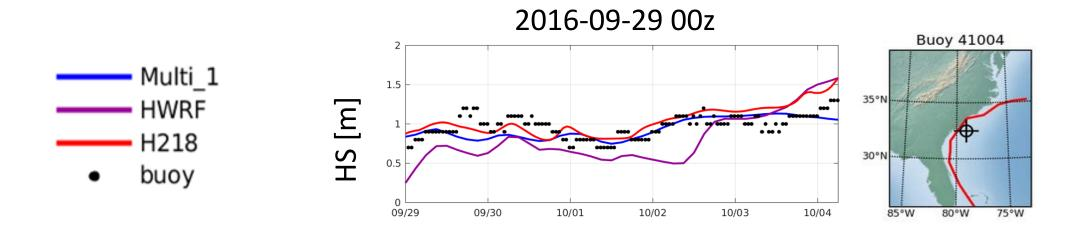
WAVEWATCH III results for Hurricane Harvey (09L2017) with H218 (One way coupled)



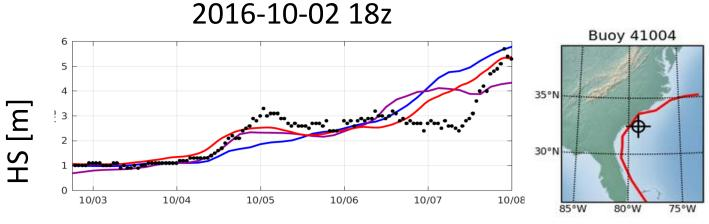
2017-08-22 18z

2017-08-23 00z

WAVEWATCH III results for Hurricane Matthew (14L2016) with H218 (One way coupled)

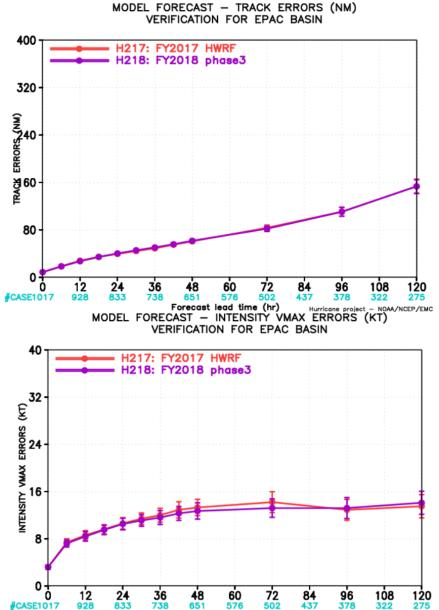


In H218 the initial condition for WW3 comes from Multi_1 (Global Wave Model). The effect of the initial condition at Buoy 41004 is evident for 12+ cycles



HWRF (H218) Verification for East Pacific Storms (2015-2017)

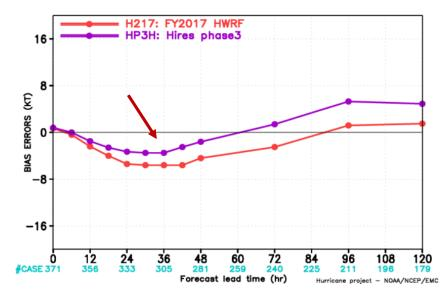
H218 Performance (EPAC Basin): Track and Intensity Errors



Forecast lead time (hr)

Hurricane project - NOAA/NCEP/EMC

IM)

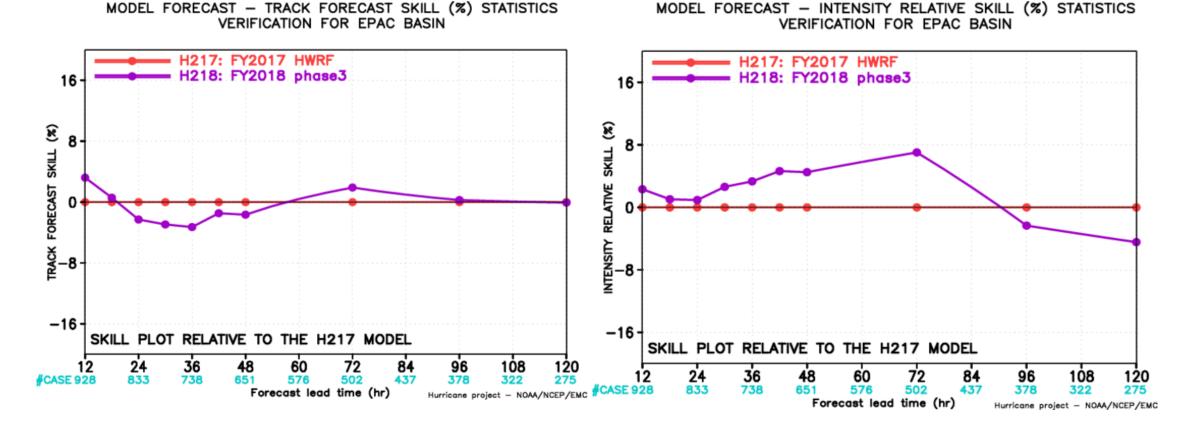


MODEL FORECAST - BIAS ERRORS (KT) VERIFICATION FOR EPAC BASIN

H218 has very similar track errors as compared to H217. The intensity errors are smaller up to Day 4 and then larger for Days 5.

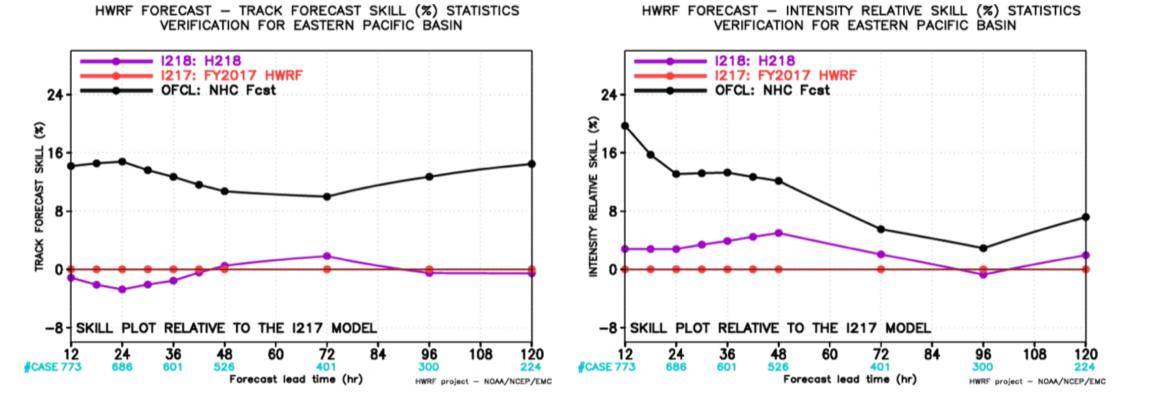
H218 has lower bias errors for the first 3 days but larger positive bias for Days 4 and 5.

Track and Intensity Skills for EPAC Basin (Late Model)



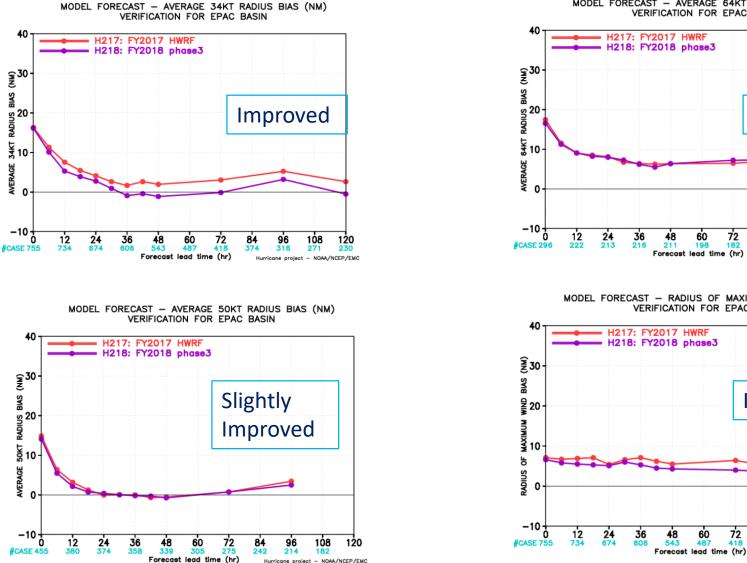
Track skill is slightly reduced for the first 2 days but is ahead for longer lead times after hr 60. Intensity skill is positive for early lead times and improved by almost 8% by Day 3. It is somewhat reduced for longer lead times.

Track and Intensity Skills for EPAC Basin (Early Model)



Official track and intensity skills are ahead of H218 but the gap has narrowed for intensity for longer lead times.

H218 Performance (EPAC Basin): Storm Size Improvements*



Hurricane project - NOAA/NCEP/EMC

MODEL FORECAST - AVERAGE 64KT RADIUS BIAS (NM) VERIFICATION FOR EPAC BASIN

Neutral

Hurricane project - NOAA/NCEP/EMC

Forecast lead time (hr) Hurricane project - NOAA/NCEP/EMC MODEL FORECAST - RADIUS OF MAXIMUM WIND BIAS (NM) VERIFICATION FOR EPAC BASIN - H218: FY2018 phase3 Improved

* official storm size estimates can have large errors for non-recon storms especially for RMW

Operational HWRF Configurations: 2017 (top) vs. 2018 (bottom)

Basin	Ocean	Data Assim	Ensemble	Vertical	Model Top	Horizontal Resolution
NATL	3D POM GDEM	Always	TDR self- cycled	75 level	10 mbar	18/6/2 kms
EPAC	3D POM RTOFS	Always	TDR self- cycled	75 level	10 mbar	18/6/2 kms
CPAC	3D POM RTOFS	None	None	75 level	10 mbar	18/6/2 kms
WPAC	3D HYCOM	None	None	61 level	10 mbar	18/6/2 kms
NIO	3D HYCOM	None	None	61 level	10 mbar	18/6/2 kms
SIO	None	None	None	43 level	50 mbar	18/6/2 kms
SPAC	None	None	None	43 level	50 mbar	18/6/2 kms
NATL	3D POM GDEM	Always	TDR self- cycled	75 level	10 mbar	13.5/4.5/1.5 kms
EPAC	3D POM RTOFS	Always	TDR self- cycled	75 level	10 mbar	13.5/4.5/1.5 kms
CPAC	3D POM RTOFS	None	None	75 level	10 mbar	13.5/4.5/1.5 kms
WPAC	3D HYCOM	None	None	75 level	10 mbar	13.5/4.5/1.5 kms
NIO	3D HYCOM	None	None	75 level	10 mbar	13.5/4.5/1.5 kms
SIO	3D HYCOM	None	None	75 level	10 mbar	13.5/4.5/1.5 kms
SPAC	3D HYCOM	None	None	75 level	10 mbar	13.5/4.5/1.5 kms

Summary

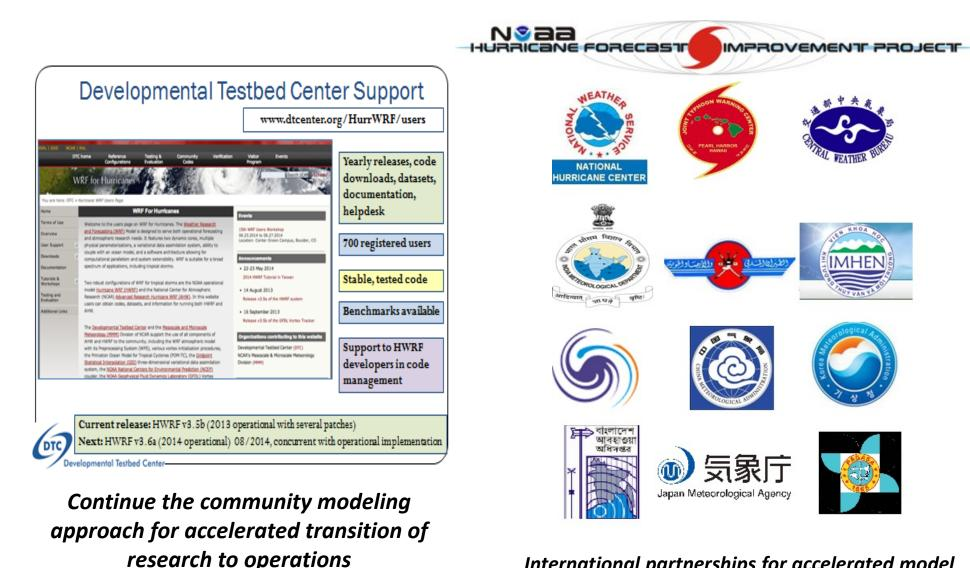
- > Further enhancements suggested for 2018 operational HWRF include:
 - Upgrades in model components consistent with observations, data assimilation improvements including GSI and improved ocean initializations.
- H218 retrospective evaluation of 2015-2017 hurricane seasons (total 941 verifiable cycles in NATL, 1017 in EPAC) demonstrated neutral to improved forecasts compared to FY17 operational HWRF (H217) and substantially improved over the baseline H18B driven by 2017 GFS;
- Results from H218 for the Atlantic basin and the North East Pacific suggested modest improvement compared to H217 for intensity (< 5%) and neutral performance for tracks;
- Results suggest reduction in intensity errors and bias for strong storms (initial intensity > 50 kts) for both (NATI, EPAC) basins;
- Storm size errors and bias were reduced for both basins at all lead times;

Summary (cont.)

- The one –way coupled WaveWatch III in H218 gives better results for Significant Wave Heights as compared to 2017 operational HWRF;
- Evaluation metrics in the skill space confirmed some positive improvements from H217;
- Horizontal and vertical high resolution, and ensemble based inner-core DA pave way for the planned future Hurricane Analysis and Forecast System (HAFS), while also bringing immediate benefits in the operations;
- Centralized HWRF Development Process for both research and operations with community involvement is critical for making further enhancements;
- Seek more direct engagement of HFIP supported researchers for active participation in model evaluation, enhancements and future R2O;
- Full credit to the entire EMC Hurricane team, NHC, HRD team and DTC team for another successful execution of pre-implementation T&E for implementing improved HWRF model in operations.

HWRF as a unique global tropical cyclone model

Operational Real-time forecast guidance for all global tropical cyclones in support of NHC, JTWC and other US interests across the Asia Pacific, North Indian Ocean and Southern Hemisphere ocean basins



International partnerships for accelerated model development & research



THE HURRICANE MULTISCALE OCEAN-COUPLED NON-HYDROSTATIC MODEL

2018 HMON V2.0.0

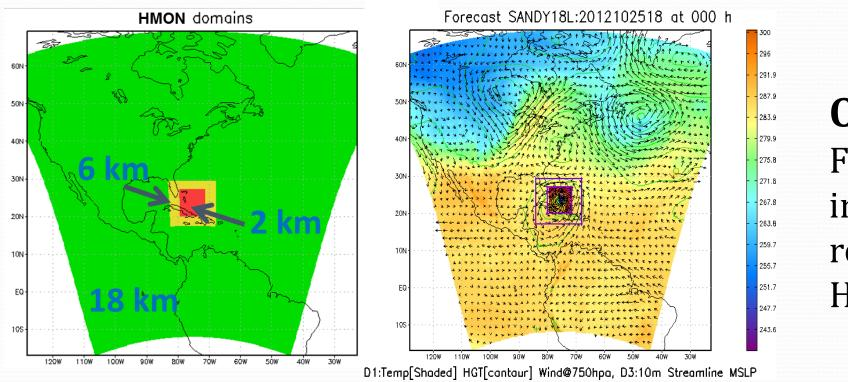
HURRICANE FORECAST

HIWPP





HMON: Hurricanes in a Multi-scale Ocean coupled Non-hydrostatic model



Operational HMON : First version implemented in 2017 (by replacing legacy GFDL Hurricane Model)

HMON: Implements a long-term strategy at NCEP/EMC for multiple static and moving nests globally, with one- and two-way interaction and coupled to other (ocean, wave, land, surge, inundation, etc.) models using NEMS-NUOPC infrastructure.

Scope of FY18 HMON Upgrades

System & Resolution Enhancements

- Upgrade to the latest NMMB dynamic core with bug fixes
- Increase vertical levels from 42 to 51
- NMMB Dycore optimization (IBM analyst)
- Change diffusion parameterization

Initialization/Data Assimilation Improvements

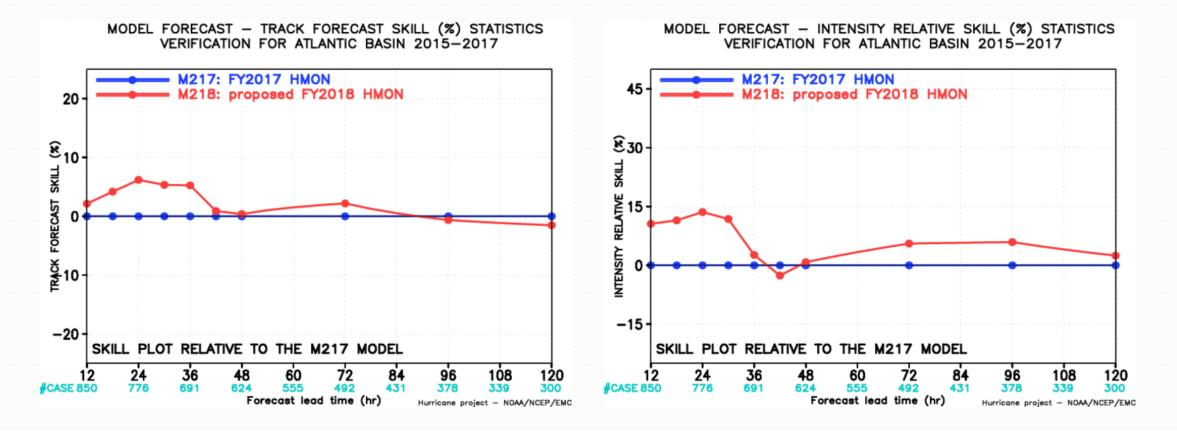
- Updated composite vortex
- Change co-ordinates for VI

> Physics Advancements

- Use scale-aware SAS scheme
- Update momentum and enthalpy exchange coefficients(Cd/Ch)
- Use GFS-EDMF PBL scheme
- Explore use of MYJ surface layer + MYJ PBL
- Coupling Upgrades
 - Add HYCOM coupling in NATL basin
 - Use unified HWRF/HMON coupler

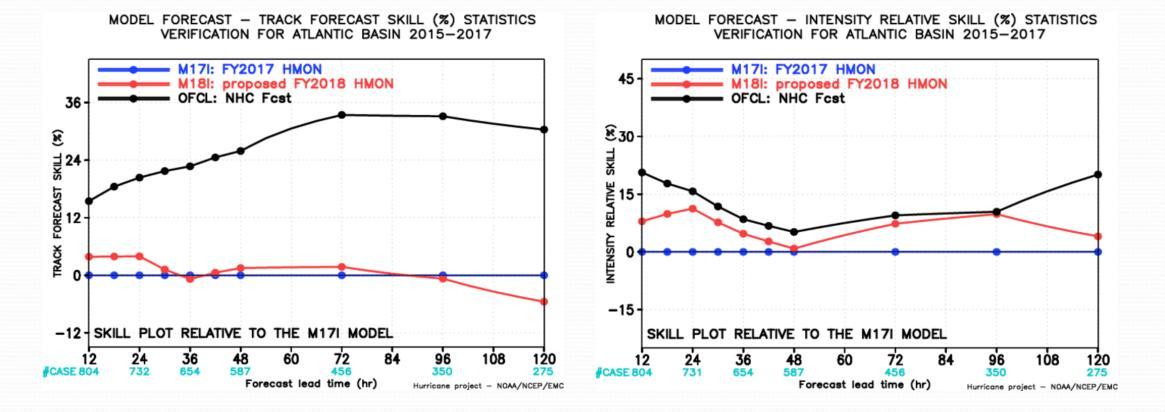
HMON (M218) Verification for North Atlantic Storms (2015-2017)

Track and Intensity skill for NATL basin (2015-2017) (Late Model)



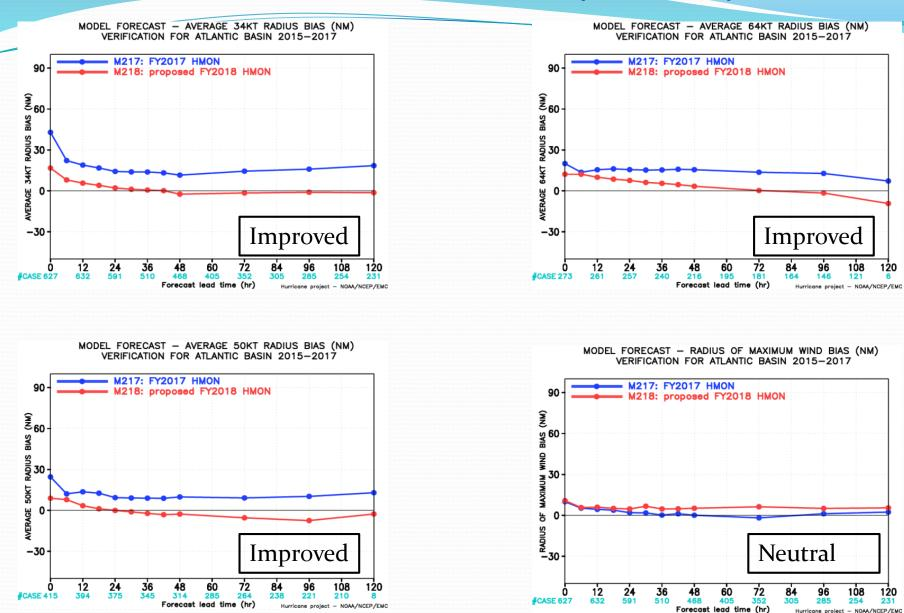
There is improvement in track skill for the early lead times of around 6% (at hr 24) while it is mostly neutral beyond day 2. Intensity skill improvements are significant at early lead times (~ 15%) and then again for late lead times at Days 3 and 4 of about 6-7%.

Track and Intensity skill for NATL basin (2015-2017) (Early Model)



Improvements in track and intensity skill as compared to the official skill over the FY2017 HMON.

Storm Size Errors for NATL basin (2015-2017)*



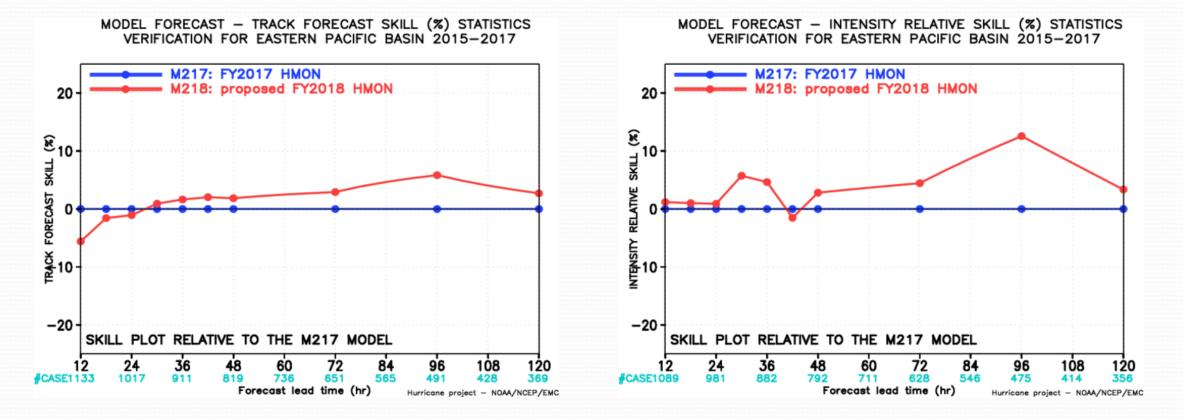
* official storm size estimates can have large errors for non-recon storms especially for RMW

Hurricane project - NOAA/NCEP/EMC

HMON (M218) Verification for East Pacific Storms (2015-2017)

Track and Intensity skill for EPAC basin (2015-2017)

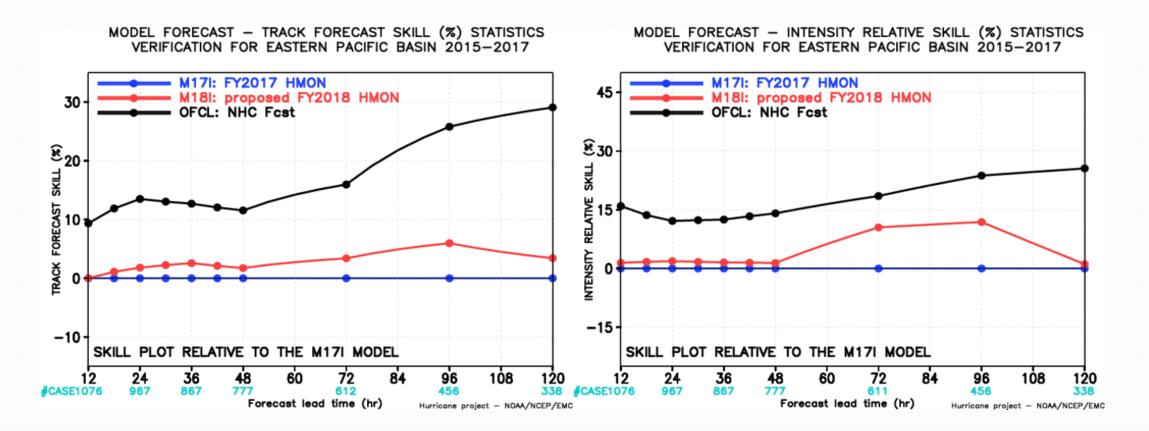
(Late Model)



Other than for the first 24 hrs, there is improvement in track skill for all lead times which reaches around 7% at Day 4. We also find intensity skill improvements at all lead times after Day 1 with improvements peaking at day 4 (> 10%).

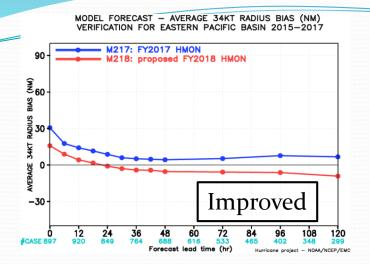
Track and Intensity skill for EPAC basin (2015-2017)

(Early Model)

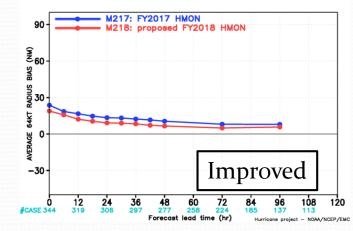


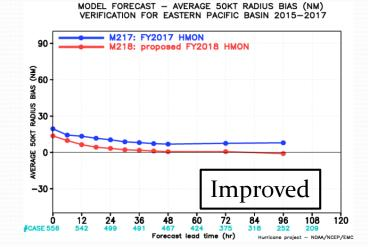
Improvements in track and intensity skill as compared to the official forecasts over the operational FY17 HMON.

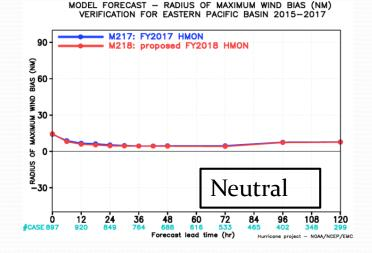
Storm Size Errors for EPAC basin (2015-2017)*



MODEL FORECAST – AVERAGE 64KT RADIUS BIAS (NM) VERIFICATION FOR EASTERN PACIFIC BASIN 2015-2017







* official storm size estimates can have large errors for non-recon storms especially for RMW

FY2018 HWRF/HMON configurations maintain diversity

Note: Items in **Red** are different

	HWRF	HMON
Dynamic core	Non-hydrostatic, NMM-E	Non-hydrostatic, NMM-B
Nesting	13.5/4.5/1.5 km; 77°/18°/6°; 75 vertical levels; Full two-way moving	18/6/2 km; 75°/12°/8°; 51 vertical levels; Full two-way moving
Data Assimilation and Initialization	Vortex relocation & adjustment, Self-cycled hybrid EnKF-GSI with inner core DA (TDR)	Modified vortex relocation & adjustment, no DA
Physics	Updated surface (GFDL), GFS-EDMF PBL, Updated Scale-aware SAS, NOAH LSM, Modified RRTM, Ferrier	Surface (GFDL), GFS-EDMF PBL, Scale-aware SAS, NOAH LSM, RRTM, Ferrier
Coupling	MPIPOM/HYCOM, RTOFS/GDEM, WaveWatch-III	HYCOM, RTOFS/NCODA, No waves
Post-processing	NHC interpolation method, Updated GFDL tracker	NHC interpolation method, GFDL tracker
NEMS/NUOPC	No	Yes with moving nests
Computation cost for forecast job	81 nodes in 98 mins	26 nodes in 95 mins

Ongoing and Near-Term Future Plans

- Continue HWRF/HMON Development Process for both research and operations with community involvement for making further enhancements;
- Seek more direct engagement of HFIP/NGGPS supported researchers for active participation in model evaluation, enhancements and future R2O;
- Higher horizontal and vertical resolution, and ensemble based inner-core Data Assimilation pave way for the planned future Hurricane Analysis and Forecast System (HAFS), while also bringing immediate benefits to operations;
- Migrate HAFS to FV3/NGGPS based systems through accelerated support from Hurricane Supplemental funding

Thank You !